

ORANGE COUNTY

PLANNING DIVISION

2024-2-B-CP-1 REGULAR CYCLE STAFFINITIATED TEXT AND MAP AMENDMENT

2010 - 2030 COMPREHENSIVE PLAN



BOARD OF COUNTY COMMISSIONERS

APRIL 22, 2025
ADOPTION PUBLIC HEARING



PREPARED BY:

ORANGE COUNTY PLANNING, ENVIRONMENTAL AND DEVELOPMENT SERVICES

PLANNING DIVISION
COMPREHENSIVE PLANNING SECTION

Interoffice Memorandum



DATE:

April 1, 2025

TO:

Mayor Jerry L. Demings

-AND-

County Commissioners

FROM:

Tanya Wilson, AICP, Director

Planning, Environmental, and Development Services

Department

CONTACT PERSON:

James Resta, AICP, Chief Planner

407-836-5624

SUBJECT:

Adoption Public Hearing - April 22, 2025, Regular Cycle Staff-

Initiated Text and Map Amendment 2024-2-B-CP-1, Kilgore

Road Rural Residential Enclave

District 1

2024-2 Regular Cycle Staff-Initiated Text and Map Amendment 2024-2-B-CP-1 is scheduled for a Board adoption public hearing on April 22, 2025: This request proposes to establish the Kilgore Road Rural Residential Enclave. Rural Residential Enclaves recognize and protect existing rural neighborhoods within or in close proximity to the Urban Service Area from suburban development pressure. There are currently five designated Rural Residential Enclaves. This amendment would designate the portion of the Kilgore Road neighborhood within the Urban Service Area as an additional Rural Residential Enclave, amend the Rural Residential Enclave policies of the Comprehensive Plan to establish a minimum 2.0-acre net developable land area requirement for the new Rural Residential Enclave, add Kilgore Road as an identified Rural Residential Corridor, and update the Zoning and Future Land Use Correlation Table.

The above-referenced 2024-2 Regular Cycle Amendment is a staff-initiated text and map amendment to the Future Land Use Element and Future Land Use Map Series of the Comprehensive Plan, to amend existing policies to create the Kilgore Road Rural Residential Enclave and add Map 25(f), to the Future Land Use Map Series.

The amendment request was heard by the Planning and Zoning Commission (PZC)/Local Planning Agency (LPA) at a transmittal public hearing on January 16, 2025, where the request was unanimously recommended for approval after questions for Staff. The Board transmittal public hearing was held on February 11, 2025, and the Board voted unanimously to transmit the Amendment. Staff received correspondence from Florida Commerce on March 17, 2025, stating that the State review of Amendment 2024-2-B-CP-1 was complete with no agency comments.

2024-2 Regular Cycle Amendment 2024-2-B-CP-1 Board Transmittal Public Hearing April 22, 2025 Page 2

PZC/LPA held an adoption public hearing on March 20, 2025, voted unanimously to recommend adoption. Following the Board adoption public hearing, the proposed amendment will become effective on May 22, 2025.

Any questions concerning this document should be directed to Alberto A. Vargas, MArch, Manager, Planning Division, at (407) 836-5802 or <u>Alberto.Vargas@ocfl.net</u> or James Resta, AICP, Chief Planner at (407) 836-5624 or <u>James.Resta@ocfl.net</u>.

ACTION REQUESTED: Make a finding of consistency with the Comprehensive Plan and TRANSMIT Staff-Initiated Text and Map Amendment 2024-2-B-CP-1.

District 1

AAV/JHS/sw

C: Jon V. Weiss, P.E., Deputy County Administrator Georgiana Holmes, Deputy County Attorney Whitney Evers, Senior Assistant County Attorney Tanya Wilson, AICP, Director, Planning, Environmental, and Development Services Jason Sorensen, AICP, Chief Planner, Planning Division Jim Resta, AICP, Chief Planner, Planning Division Olan D. Hill, AICP, Assistant Manager, Planning Division Nicolas Thalmueller, AICP, Planning Administrator, Planning Division Read File

TABLE OF CONTENTS

INTRODUCTION	Tab
REGULAR CYCLE AMENDMENT	Tab

Staff-Initiated Text and Map Amendment

Amendment			Page
1.	2024-2-B-CP-1 Kilgore Road Rural Residential Enclave	Text and map amendments to the Future Land Use Element and Future Land Use Map Series of the Comprehensive Plan, to amend existing policies to create the Kilgore Road Rural Residential Enclave and add Map 25(f), to the Future Land Use Map Series.	1

BCC Adoption April 22, 2025

2024 SECOND REGULAR CYCLE STAFF-INITIATED TEXT AND MAP AMENDMENT

AMENDMENT TO THE 2010-2030 COMPREHENSIVE PLAN BOARD OF COUNTY COMMISSIONERS ADOPTION BOOK

INTRODUCTION

This is the Board of County Commissioners (Board) adoption public hearing staff report for the Second Regular Cycle State Expedited Review Amendment 2024-2-B-CP-1 to the Future Land Use Map (FLUM) and Comprehensive Plan (CP). The adoption public hearing for this amendment was conducted before the Planning and Zoning Commission (PZC)/Local Planning Agency (LPA) on March 20, 2025, and will go before the BCC for an adoption public hearing on April 22, 2025.

The 2024-2 Regular Cycle Staff-Initiated Text and Map Amendment scheduled for the Board consideration on April 22, 2025, was heard by the PZC/LPA at a transmittal public hearing on January 16, 2025, and by the Board at a transmittal public hearing on February 11, 2025.

The 2024-2 **Regular Cycle–State-Expedited** Review Amendment scheduled for consideration on April 22 is a staff-initiated text and map amendment to the Future Land Use Element and Future Land Use Map Series of the Comprehensive Plan, to amend existing policies to create the Kilgore Road Rural Residential Enclave and add Map 25(f), to the Future Land Use Map Series.

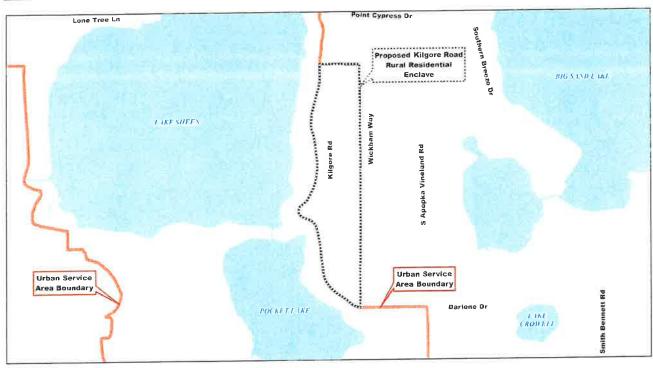
The 2024-2 **Regular Cycle State-Expedited** Review Amendment was reviewed by the Florida Department of Commerce (Department), as well as other state and regional agencies. On March 14, 2025, the Department issued a comment letter, which did not contain any concerns about the amendment undergoing the State-Expedited Review process. Pursuant to 163.3184, F.S., the proposed amendment must be adopted within 180 days of the comment letter. The Regular Cycle Amendment undergoing the State-Expedited Review process will become effective 31 days after the Department notifies the County that the plan amendment package is complete. This amendment is expected to become effective in June 2025, provided no challenges are brought forth for the amendment.

Any questions concerning this document should be directed to Alberto A. Vargas, MArch., Manager, Planning Division, at (407) 836-5802 or <u>Alberto.Vargas@ocfl.net</u>, or Jason Sorensen, AICP, Chief Planner, at (407) 836-5602 or <u>Jason.Sorensen@ocfl.net</u>.

2024-2-B-CP-1 Regular Cycle Comprehensive Plan Amendment								
	Staff-Initiated Comprehensive Text and Map Amendment							
Amendment Number	Amendment Number Sponsor Description of Proposed Changes to the 2010-2030 Comprehensive Plan (CP) Project Planner Rezoner Staff Rec							
2024-2-B-CP-1 (Kilgore Road Rural Residential Enclave)	Planning Division	Text and map amendments to the Future Land Use Element and Future Land Use Map Series of the Comprehensive Plan, to amend existing policies to create the Kilgore Road Rural Residential Enclave and add Map 25(f), to the Future Land Use Map Series.	Maria Cahill	N/A	Adopt	Adopt (7-0)		

ABBREVIATIONS INDEX:

ABBREVIATIONS INDEX: CP-Comprehensive Plan; FLUM-Future Land Use Map; FLUE-Future Land Use Element; GOPS-Goals, Objectives, and Policies; OBJ-Objective



The	following meetings and he	arings have been held:	Project Information
Rep	Report/Public Hearing Outcome		Title: Amendment 2024-2-B-CP-1, Kilgore Road Rural Residential Enclave
√	Kilgore Road neighborhood community meetings were held July 25, 2024, November 13, 2024, and December 18, 2024. Residents expressed support for establishing a Rural Residential Enclave for the Kilgore Road neighborhood.		Division: Planning
✓	Staff Report	Recommend Transmittal	
✓	LPA Transmittal January 16, 2025	Recommended Transmittal (6-0)	Request: This request proposes to establish the Kilgore Road Rural Residential Enclave. Rural Residential Enclaves recognize and protect existing rural neighborhoods within or in close
✓	BCC Transmittal February 11, 2025	Transmit (6-0)	proximity to the Urban Service Area from suburban development pressure. There are currently five designated Rural Residential Enclaves. This amendment would designate the portion of the Kilgore Road neighborhood within the Urban
1	State Comments March 14, 2025	Staff received no comments on or objections to the proposed amendment.	Service Area as an additional Rural Residential Enclave, amend the Rural Residential Enclave policies of the Comprehensive Plan to establish a minimum 2.0-acre net developable land area requirement for the new Rural Residential Enclave, add Kilgore Road as an identified Rural Residential Corridor, and update the Zoning and Future Land Use Correlation Table.
✓	LPA Adoption March 20, 2025	Recommend Adoption (6-0)	Revision: Future Land Use Element Policies FLU2.5.2, FLU2.5.4, and FLU8.1.1
	BCC Adoption	April 22, 2025	Addition: Map 25(f) of the Future Land Use Map Series, Kilgore Road Rural Residential Enclave

STAFF RECOMMENDATION

Staff recommends that the Board of County Commissioners make a finding of consistency with the Comprehensive Plan, determine that the proposed amendment is in compliance, and **ADOPT** Text Amendment 2024-2-B-CP-1 establishing the Kilgore Road Rural Residential Enclave.

LOCAL PLANNING AGENCY RECOMMENDATION AND BOARD OF COUNTY COMMISSIONERS ACTION

On January 16, 2025, the Local Planning Agency (LPA) recommended **TRANSMITTAL** of proposed **Amendment 2024-2-B-CP-1**, establishing the Kilgore Road Rural Residential Enclave. On February 11, 2025, after public input and discussion, the Board of County Commissioners (BCC) agreed with the LPA's recommendation and **TRANSMITTED** Amendment **2024-2-B-CP-1** for state and regional agency review.

In their comment letter dated March 14, 2025, the Florida Department of Commerce stated that it had no comments on the proposed amendment. **Amendment 2024-2-B-CP-1** returned for its adoption public hearing before the LPA on March 20, 2025. After public input and discussion, the LPA recommended **ADOPTION** of the proposed amendment. **Amendment 2024-2-B-CP-1** is scheduled for its adoption public hearing before the BCC on April 22, 2025.

ANALYSIS

1. Background

Orange County is at the center of a highly dynamic region that has become one of the world's leading destinations since the 1970s. Over that period, many rural or semi-rural neighborhoods have transitioned into urban or suburban neighborhoods, while others have maintained their historic rural development patterns.

Some of these rural neighborhoods are located within or in close proximity to the Orange County Urban Service Area (USA) boundary and can be considered as "Rural Residential Enclaves". They are characterized as single-family neighborhoods with a homogenous and stable pattern of development, fairly defined geographic boundaries, and very low residential densities that are commonly associated with rural settings.

In 2015 and at the request of several members of the Orange County Board of County Commissioners (BCC), Orange County staff began a Small Area Study for four neighborhoods in unincorporated Orange County that have relatively low densities of residential development, have retained a rural or agricultural character and development pattern, and have inconsistencies between the zoning of the area and the applicable Future Land Use Map designation.

In 2018, Rural Residential Enclaves were first established to recognize and protect these existing rural neighborhoods from suburban development pressure that is otherwise encouraged by the County's existing development framework and urban infill policies. The amendment adopted by Ordinance No. 2018-17 designated the boundaries for three Rural Residential Enclaves (Lake Mabel, Berry Dease, and

Chickasaw), established minimum lot sizes and other development guidelines, and updated the Zoning and Future Land Use Correlation Table. Later that year, Ordinance No. 2018-23 established the Rocking Horse Road Rural Residential Enclave, and in 2023, Ordinance No. 2023-04 established the Orlando-Kissimmee Farms Rural Residential Enclave.

The adopted policies establish a definition of Rural Residential Enclaves, thus providing guidance to elected officials, staff, and residents. They also outline the requirements of the designation and state that the creation of new Rural Residential Enclaves must be initiated by the BCC or by County staff in coordination with the BCC, with notice to and participation from property owners and local residents.

The Kilgore Road neighborhood is located along Kilgore Road, Darlene Drive, and Charles E. Limpus Road, just west of S Apopka Vineland Road in District 1. Most lots west of Kilgore Road and northwest of Charles E. Limpus Road have direct access to either Lake Sheen or Pocket Lake. While the majority of the neighborhood falls within the County's Urban Service Area (USA), existing single-family lots generally range in size from 1 to 2 acres with very deep front yard setbacks. As commonly seen in rural communities, Kilgore Road, Darlene Drive, and Charles E. Limpus Road have narrow cross-sections with grass shoulders and limited lane striping. These roads also rely on drainage swales due to the absence of curb-and-gutter systems. With only a few exceptions, existing single-family homes are dependent upon private septic systems and potable water wells.

Much of the Kilgore Road neighborhood falls within the USA and has an existing Low Density Residential (LDR) Future Land Use Map (FLUM) designation, with a maximum allowable density of 4 dwelling units per net acre. Portions of lots that have direct access to Lake Sheen or Pocket Lake, or lots along Charles E. Limpus Road, have a Rural/Agricultural (R) FLUM designation, with a maximum allowable density of 1 dwelling unit per 10 net developable acres, and are not located in the USA.

The majority of the greater Kilgore Road neighborhood is currently zoned R-CE (Country Estate District), which requires a minimum 1-acre lot size for any proposed lot split application. A limited number of parcels closer to the Kilgore Road and S Apopka Vineland Road intersection are zoned PD (Planned Development District). Immediately east of the Kilgore Road neighborhood are two adjacent suburban, single-family subdivisions that are solely accessed from S Apopka Vineland Road and are zoned R-1AA (Single-Family Dwelling District), which permits a minimum lot size of 10,000 square feet. None of the PD-or R-1AA-zoned properties are included in the proposed Kilgore Road Rural Residential Enclave boundary.

Kilgore Road Neighborhood Community Meetings

A community meeting was held on July 25, 2023, with the Kilgore Road neighborhood regarding the proposed Vision 2050 Comprehensive Plan update and the County's proposed form-based zoning code, Orange Code. Most Kilgore Road neighborhood residents and property owners were unaware of their current LDR FLUM designation and location within the USA. After learning about the maximum residential density considered under the current LDR FLUM designation and the proposed Vision 2050 Suburban Neighborhood (SN) Place Type/FLUM designation, attendees expressed concern about potential new development and rezoning applications. After expressing their skepticism that such applications would be denied by the County, attendees asked if any guarantees could be provided. Some residents also asked

how the proposed Vision 2050 Comprehensive Plan and Orange Code would benefit them if it included no further protections from intrusive development applications.

Attendees were far more concerned about the possibility of future development applications in the Kilgore Road neighborhood and less about the proposed Vision 2050 FLUM designations and Orange Code zoning districts. Despite having a better understanding of the proposed density within the proposed Vision 2050 Suburban Neighborhood (SN) Place Type designation and the continued large-lot development standards within the proposed Orange Code T2.1 and T3.1 transect zones, residents still voiced their skepticism that the new plan and code would provide long-term protections.

Aware of the County's Rural Residential Enclave provisions in the Comprehensive Plan, one resident asked if this designation could be applied to the Kilgore Road neighborhood to provide greater protection from potential lot split and development applications. Planning Division staff then proceeded to explain the purpose and intent of a Rural Residential Enclave designation for the benefit of those who were unfamiliar. Based in part on the input received during the July 25 community meeting, District 1 Commissioner Nicole Wilson prepared and submitted a Commissioner's Report to the Mayor and Board outlining the need to designate the Kilgore Road neighborhood as a Rural Residential Enclave. During a subsequent Board meeting on August 13, 2024, the topic was formally discussed by the Board, and direction was given to staff to initiate the amendment process.

The first of two community meetings solely related to the proposed Kilgore Road Rural Residential Enclave was held on November 13, 2024, at Bay Meadows Elementary School. The meeting was attended by 32 residents and property owners. During this meeting, staff outlined the purpose of Rural Residential Enclaves and began assessing residents' sentiments for applying this designation to the Kilgore Road neighborhood.

The second and final Kilgore Road Rural Residential Enclave-related community meeting was held on December 18, 2024, at the Orange County Sportsmen's Association. This meeting was attended by 97 residents and property owners. Building on the information and insight obtained from residents during the first meeting, the primary objective of this engagement was to build community consensus on both the boundary of the proposed Kilgore Road Rural Residential Enclave and the desired minimum lot size within it. Residents were also assured that any existing and legally created lots with less acreage than the minimum net developable lot area for new development under the intended Kilgore Road Rural Residential Enclave provisions would remain buildable, subject to underlying zoning standards. The meeting concluded with clear community consensus for a minimum net developable land area of 2.0 acres and with an enclave boundary that only included land within the USA and with direct access to Kilgore Road.

Figure 1 provides an aerial view of the proposed Kilgore Road Rural Residential Enclave with the USA boundary shown. **Figure 2** depicts the currently-adopted Future Land Use designation of the proposed Kilgore Road Rural Residential Enclave, and **Figure 3** illustrates the present zoning classification.

Figure 1, Aerial Map

Proposed Kilgore Road Rural Residential Enclave Aerial Map

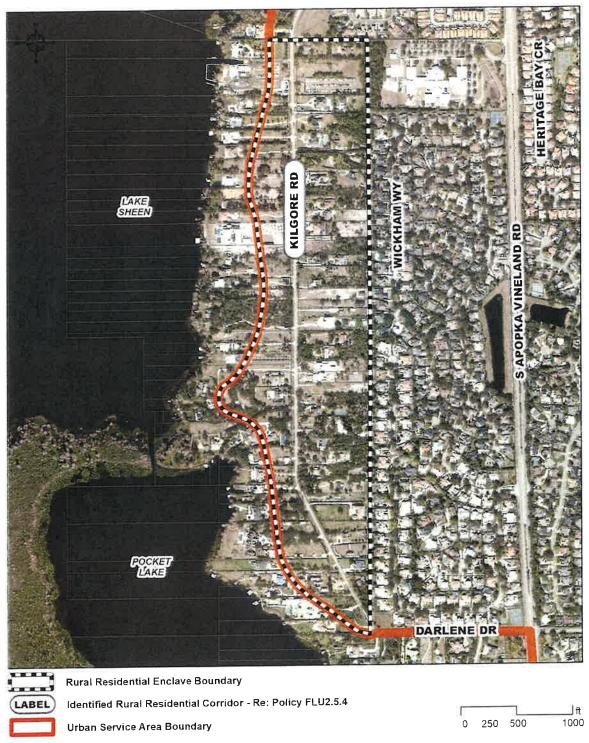


Figure 2, Future Land Use Map

Proposed Kilgore Road Rural Residential Enclave Future Land Use Map



Figure 3, Zoning

Proposed Kilgore Road Rural Residential Enclave Zoning Map



2. Amendment Analysis

If approved, the proposed amendment would make the following changes to Future Land Use Element Policies FLU2.5.2 and FLU2.5.4—included under Objective FLU2.5, Rural Residential Enclaves—and Policy FLU8.1.1, containing the Zoning and Future and Future Land Use Correlation Table. Approval of this requested amendment would also add Map 25(f), Kilgore Road Rural Residential Enclave, to the Future Land Use Map Series.

- Amends Policy FLU2.5.2, adding a new (f) establishing the Kilgore Road Rural Residential Enclave and correcting a scrivener's error through the addition of an (e) prior to new (f) reflecting the previous adoption of the Orlando-Kissimmee Farms Rural Residential Enclave by Ordinance No. 2023-04 to maintain internal consistency with Policy FLU2.5.4.
- Amends Policy FLU2.5.4 to add the new (f) establishing a 2.0-acre minimum net developable land area requirement for the Kilgore Road Rural Residential Enclave and adding Kilgore Road as an identified Rural Residential Corridor along which the existing rural design guidelines for Rural Residential Enclaves will apply.
- Makes corresponding changes to Policy FLU8.1.1, updating the text of the Zoning and Future Land Use Correlation Table pertaining to Rural Residential Enclaves for consistency.
- Amends the Future Land Use Map Series to include Map 25(f), establishing the portion of the Kilgore Road neighborhood within the Urban Service Area as a Rural Residential Enclave (**Figure 4**).

3. Amendments to Rural Residential Enclave Policies

Listed below are the revised policies proposed through this amendment and the new proposed Map 25(f) of the Future Land Use Map Series creating the Kilgore Road Rural Residential Enclave.

Affected language is shown in <u>underline</u>/strikethrough format, with asterisks (***) representing breaks between unchanged policies.

- FLU2.5.2 The following Rural Residential Enclaves are hereby established, with boundaries defined on Maps 25(a) through 25(d)(f) of the Future Land Use Map Series:
 - a) Lake Mabel Rural Residential Enclave
 - b) Berry Dease Rural Residential Enclave
 - c) Chickasaw Rural Residential Enclave
 - d) Rocking Horse Rural Residential Enclave
 - e) Orlando-Kissimmee Farms Rural Residential Enclave
 - f) <u>Kilgore Road Rural Residential Enclave</u> (Added 8-31-18, Ord. 2018-17; Amended 5-4-21, Ord. 2018-23)
- Properties within Rural Residential Enclaves shall be subject to the minimum net developable land area* requirements and corridor guidelines as specified below, and as depicted on Maps 25(a) through 25(e)(f) of the Future Land Use Map Series.

Rural Residential Enclave	Minimum Net Developable Land Area Requirement	Identified Rural Residential Corridors	FLU Map Reference	
Lake Mabel	1.0 Ac. Min.	None	25(a)	
Berry Dease	2.0 Ac. Min.	Berry Dease Road Sunderson Road Gregory Road	25(b)	
Chickasaw	1.0 Ac. Min	S. Chickasaw Trail Chickasaw Farms Lane	25(c)	
Rocking Horse	2.0 Ac. Min	Rocking Horse Road Tamanaco Trail Koi Road	25(d)	
Orlando-Kissimmee Farms 2.0 Ac. Min		New Hope Road Beth Road Whispering Pines Road Happy Lane Bicky Road Seth Road Hidden Trail	25(e)	
Kilgore Road	2.0 Ac. Min	Kilgore Road	<u>25(f)</u>	

^{*}Minimum Net Developable Land Area as defined by Policy FLU1.1.2B.

An undeveloped parcel of property that was legally created and recorded in the Public Records of Orange County prior to July 10, 2018, in the Lake Mabel, Berry Dease, and Chickasaw Rural Residential Enclaves; prior to October 16, 2018, in the Rocking Horse Rural Residential Enclave; and prior to (date of adoption – TBD) in the Kilgore Road Rural Residential Enclave and which meets all other applicable laws and regulations, shall be entitled to develop a single-family residential structure on such parcel without further board action regardless of whether such parcel meets the minimum net developable land area requirements of this Policy. (Added 08/18, Ord. 2018-17; Amended 10/18, Ord. 2018-23; Amended 01/21, Ord. 2021-04; Amended 01/23, Ord. 2023-04)

FLU8.1.1 The following future land use and zoning correlation table shall be used to determine zoning consistency with the Future Land Use Map. Land use compatibility, the location, availability and capacity of services and facilities; market demand, and environmental features shall also be used in determining which specific zoning district is most appropriate.

Density is restricted to the maximum allowed by the Future Land Use Map designation regardless of zoning.

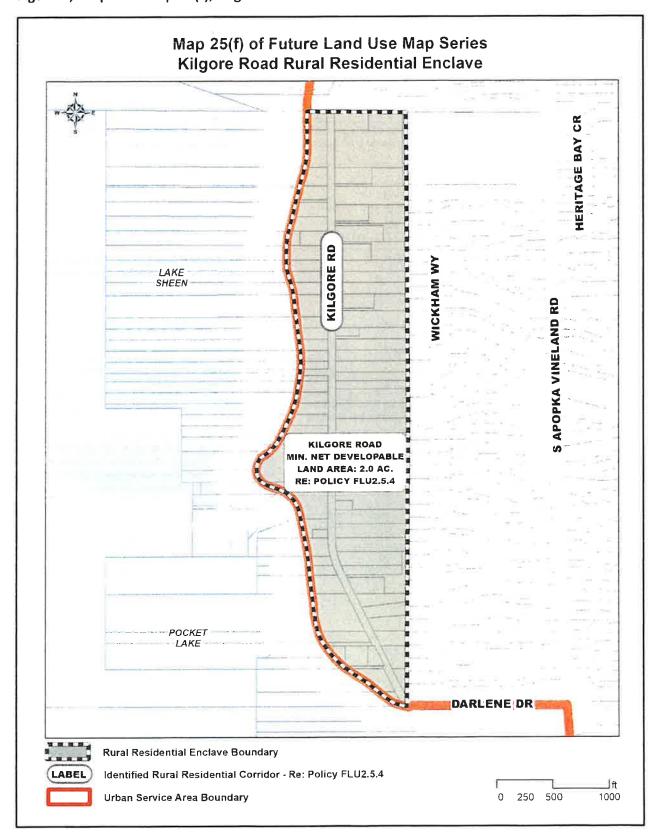
Density and Floor Area Ratio (FAR) calculation shall be defined as the language specified in Future Land Use Element Policy FLU1.1.2(C).

Orange County's **Future Land Use and Zoning Correlation Table** is referenced herein as follows:

Future Land Use and Zoning	Correlation		
FLUM Designation	Density/Intensity	Zoning Districts	
Urban Residential		*	
Low Density Residential (LDR)	(0 to 4 du/ac)****	A-1*, A-2*, R-CE* R-1, R-2**, R-1A, R-1AA, R-1AAA, R-1AAAA, R-T-1, R-T-2, R-L-D, PD, U-V * R-CE is not available as a rezoning request in the USA.	
Low-Medium Density Residential (LMDR)	(0 to 10 du/ac) + workforce housing bonus	R-1, R-1A, R-2, R-T, R-T-1, PD, U-V	
Medium Density Residential (MDR)	(0 to 20 du/ac) + workforce housing bonus	R-2, R-3, UR-3, PD, U-V	
Medium-High Density Residential (MHDR)	(0 to 35 du/ac) + workforce housing bonus	R-2, R-3, UR-3, PD, U-V	
High Density Residential (HDR)	(0 to 50 du/ac) + workforce housing bonus	R-2, R-3, UR-3, PD, U-V	
Urban and/or Non-Resident	ial		
Office (O)	1.25 FAR Unless otherwise restricted by County policy or code	P-O, PD	
Commercial (C)	1.50 FAR unless otherwise restricted or increased by County policy or code	C-1, C-2, C-3, P-O, PD	
Industrial (IND)	.75 FAR	I-1A, I-1/I-5, I-2/I-3, I-4, PD	
Institutional (INST)	2.0 FAR	Any	
Educational (EDU)	2.0 FAR	PD	

Future Land Use and Zoning	Correlation		
FLUM Designation	Density/Intensity	Zoning Districts	
Urban Mixed Use			
Planned Development (PD)	See FLU8.1.2 and FLU8.1.4	PD	
I-Drive Activity Center Mixed Use (ACMU) I-Drive Activity Center Residential (ACR)	See I-Drive Element	PD	
Mixed-Use Corridor (MUC) (Staff-initiated)	3.0 FAR unless otherwise restricted by County policy or code (11 to 20 DU/AC)	PD, (Mixed Use District – to be developed); Staff- initiated; Urban Service Area only	
Area Specific			
Neighborhood Center (NC) Neighborhood Activity Corridor (NAC) Neighborhood Residential (NR)	40 DU/AC (2.0) 25 DU/AC (1.0) 20 DU/AC (.40) Study required per FLU8.3.1	NC NAC NR	
Village Classification (V) (Horizon West)	See Policy FLU4.1.9	PD within adopted Village Boundary or convention zoning districts within a Rural Residential Enclave (See below)	
Traditional Neighborhood Development (TND)		PD	
Growth Center (GC)	See FLU Goal 7	PD	
Innovation Way Overlay	See FLU Goal 5	Innovation Way – Planned Development – Regulating Plan (IW-PD-RP)	
I-Drive District Overlay	See Conceptual Regulating Plan, Map 23 of Future Land Use Map Series	PD, C-1, C-2, I-2/I-3	
Rural Residential Enclave (FLUM designation varies) See Objective OBJ2.5, related subpolicies, and Maps 25(a) through 25(d)(f) of the Future Land Use Map Series.		PD, R-CE, A-1, A-2, A-R, R-1A, R-1AA (See: Maps 25(a) through 25(d)(f) of the Future Land Use Maps Series for minimum area requirements and location of identified Rural Residential Corridors.	
***	***	***	

Figure 4, Proposed Map 25(f), Kilgore Road Rural Residential Enclave



PLANNING AND ZONING COMMISSION (PZC)/LOCAL PLANNING AGENCY (LPA) PUBLIC HEARING SYNOPSIS (January 16, 2025)

Staff presented the staff-initiated **Amendment 2024-2-B-CP-1** establishing the Kilgore Road Rural Residential Enclave with the recommendation of TRANSMITTAL. Following the staff presentation, one member of the public who lives on Kilgore Road spoke in support of the Rural Residential Enclave designation for Kilgore Road neighborhood. The Local Planning Agency found the amendment sufficiently complete, the amendment has the potential to be found in compliance, and recommended to the Board of County Commissioners **TRANSMITTAL** for state and regional agency review.

Motion / Second David Boers / Eric Gray

Voting in Favor Camille Evans, George Wiggins, Nelson Pena, Michael Arrington,

David Boers, and Eric Gray

Voting in Opposition None

Absent Evelyn Cardenas and Eddie Fernandez

BOARD OF COUNTY COMMISSIONERS TRANSMITTAL PUBLIC HEARING SYNOPSIS (February 11, 2025)

Amendment 2024-2-B-CP-1 establishing the Kilgore Road Rural Residential Enclave was presented to the Board of County Commissioners on February 11, 2025, with the LPA and staff recommendation of TRANSMITTAL. Following the staff presentation, one member of the public spoke in support of the Kilgore Road Rural Residential Enclave designation for the Kilgore Road neighborhood. After discussion, the BCC found the amendment sufficiently complete, has the potential to be found in compliance and a motion was made by Commissioner Wilson and seconded by Commissioner Uribe to transmit Amendment 2024-2-B-CP-1 for state and regional agency review.

The motion carried 6-0 to TRANSMIT Amendment 2024-2-B-CP-1.

Motion/Second Commissioner Wilson / Commissioner Uribe

Voting in Favor Mayor Demings, Commissioner Wilson, Commissioner Uribe, Commissioner Gomez Cordero, Commissioner Semrad, Commissioner Scott

Voting in Opposition None

Absent Commissioner Moore

PLANNING AND ZONING COMMISSION (PZC)/LOCAL PLANNING AGENCY (LPA) PUBLIC HEARING SYNOPSIS (March 20, 2025)

Chief Planner Jim Resta provided an overview of staff-initiated **Amendment 2024-2-B-CP-1**, establishing the Kilgore Road Rural Residential Enclave, with the recommendation that the LPA make a finding of **consistency** with the Comprehensive Plan and recommend **ADOPTION** of the proposed amendment. One

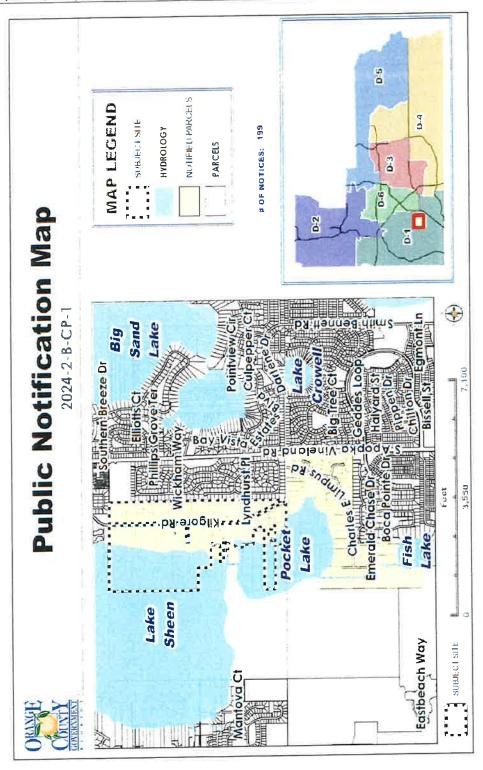
member of the public, who lives on Kilgore Road, spoke in support of the designation of the Kilgore Road neighborhood as a Rural Residential Enclave.

Commissioner Wiggins made a motion, seconded by Commissioner Holt, to recommend to the Board of County Commissioners **ADOPTION** of Amendment 2024-2-B-CP-1. The motion carried by a vote of 6-0, with Commissioners Cardenas, Fernandez, Gray, Holt, Pena, and Wiggins voting in favor of adoption.

Nelson Pena, and George Wiggins

Voting in Opposition None

Absent Michael Arrington, David Boers, and Camille Evans



1 2 3		DRAFT 03-31-25
4	ORDINANCE NO. 2025	
5 6 7	AN ORDINANCE PERTAINING TO COMPREHENSIVE PLANNING IN ORANGE COUNTY, FLORIDA; AMENDING	
8	THE ORANGE COUNTY COMPREHENSIVE PLAN,	
9	COMMONLY KNOWN AS THE "2010-2030	
10	COMPREHENSIVE PLAN," AS AMENDED, BY ADOPTING AN AMENDMENT PURSUANT TO SECTION 163.3184(3),	
11	FLORIDA STATUTES, FOR THE 2024 CALENDAR YEAR	
12 13 14	(SECOND CYCLE); AND PROVIDING AN EFFECTIVE	
14	DATE.	
15	BE IT ORDAINED BY THE BOARD OF COUNTY COMMISS	JONERS OF
16	BE II ORDAINED BY THE BOARD OF COUNTY COMMISS	NONERS OF
17	ORANGE COUNTY:	
18	Section 1. Legislative Findings, Purpose, and Intent.	
19	a. Part II of Chapter 163, Florida Statutes, sets forth procedures and rec	quirements for
20	a local government in the State of Florida to adopt a comprehensive plan and am	endments to a
21	comprehensive plan;	
22	b. Orange County has complied with the applicable procedures and re	equirements of
23	Part II of Chapter 163, Florida Statutes, for amending Orange County's 2010-2030 C	comprehensive
24	Plan; and	
25	c. On April 22, 2025, the Board of County Commissioners held a pub	olic hearing on
26	the adoption of the proposed amendment to the Comprehensive Plan, as des	cribed in this
27	ordinance, and decided to adopt it.	
28	Section 2. Authority. This ordinance is adopted in compliance with an	nd pursuant to
29	Part II of Chapter 163, Florida Statutes.	
30	Section 3. Amendment to the Future Land Use Map Series. The Comp.	rehensive Plan
31	is hereby amended by adding Map 25(f) to the Future Land Use Map Series, as	s illustrated at

32	Appendix "A," attac	hed her	reto and	incorpor	ated h	erein.					
33	Section 4.	Amen	dments	to the	Text	of th	e Future	Land	Use	Element.	The
34	Comprehensive Plan	is here	eby furth	er amer	nded b	y amer	ding the	text of	the F	uture Land	Use
35	Element to read as fo	llows, v	with unde	erlines sl	howing	g new n	umbers a	nd word	s, and	l strike-thro	ughs
36	indicating repealed n	umbers	and wor	ds. (Wo	ords, nu	ımbers	and letter	s withir	n brac	kets identif	y the
37	amendment number a	and edit	orial not	es, and s	shall n	ot be co	dified.)				
38					*	* *					
39	[Amendment 2024-2	2-B-CP	-1:]								
40 41 42 43 44 45 46 47 48	FLU2.5.2	bound Map S a) La b) Bo c) Cl d) Ro e) O	laries def Series: ake Mabe erry Deas nickasaw ocking H	fined on el Rural se Rural Rural F forse Ru issimme	Maps Resider Resider Resider Resider Resider	25(a) the ential Ential Ential Ential Ential Ential Ential Ential	nrough 25 nclave nclave clave l Enclave l Residen	(d) (<u>f)</u> of	f the F	stablished, Future Lanc	
49						* * *					
50 51 52 53 54	FLU2.5.4 Properties within Rural Residential Enclaves shall be subject to the minimum net developable land area* requirements and corridor guidelines as specified below, and as depicted on Maps 25(a) through 25(e)(f) of the Future Land Use Map Series.										
	Rural Residential Enclave		Minimur Developa				ied Rural ntial Corria	lors		FLU Map Reference	

Rural Residential Enclave	Minimum Net Developable Land Area Requirement	Identified Rural Residential Corridors	FLU Map Reference	
Lake Mabel	1.0 Ac. Min.	None	25(a)	
Berry Dease	2.0 Ac. Min.	Berry Dease Road Sunderson Road Gregory Road	25(b)	
Chickasaw	1.0 Ac. Min.	S Chickasaw Trail Chickasaw Farms Lane	25(c)	
Rocking Horse	2.0 Ac. Min.	Rocking Horse Road Tamanaco Trail Koi Road	25(d)	

Orlando-	2.0 Ac. Min.	New Hope Road	25(e)
Kissimmee		Beth Road	
Farms		Whispering Pines Road	
		Happy Lane	
		Bicky Road	
		Seth Road	
		Hidden Trail	
Kilgore Road	2.0 Ac. Min.	Kilgore Road	<u>25(f)</u>

^{*}Minimum Net Developable Land Area as defined by Policy FLU1.1.2B

An undeveloped parcel of property that was legally created and recorded in the Public Records of Orange County prior to July 10, 2018, in the Lake Mabel, Berry Dease, and Chickasaw Rural Residential Enclaves; prior to October 16, 2018, in the Rocking Horse Rural Residential Enclave; and prior to (date of adoption – TBD) in the Kilgore Road Rural Residential Enclave and which meets all other applicable laws and regulations, shall be entitled to develop a single-family residential structure on such parcel without further board action regardless of whether such parcel meets the minimum net developable land area requirements of this Policy.

FLU8.1.1 The following future land use and zoning correlation table shall be used to determine zoning consistency with the Future Land Use Map. Land use compatibility, the location, availability and capacity of services and facilities; market demand, and environmental features shall also be used in determining which specific zoning district is most appropriate.

Density is restricted to the maximum allowed by the Future Land Use Map designation regardless of zoning.

Density and Floor Area Ratio (FAR) calculation shall be defined as the language specified in Future Land Use Element Policy FLU1.1.2(C).

Orange County's Future Land Use and Zoning Correlation Table is referenced herein as follows:

Future Land Use and Zoning Correlation				
FLUM Designation	Density/Intensity	Zoning Districts		
Urban Residential				
Low Density Residential (LDR)	(0 to 4 du/ac)****	A-1*, A-2*, R-CE* R-1, R-2**, R-1A, R-1AA, R-1AAA, R-1AAAA, R-1-1, R-T-2, R-L-D, PD, U-V * R-CE is not available as a rezoning request in the USA.		
Low-Medium Density Residential (LMDR)	(0 to 10 du/ac) + workforce housing bonus	R-1, R-1A, R-2, R-T, R-T-1, PD, U-V		
Medium Density Residential (MDR)	(0 to 20 du/ac) + workforce housing bonus	R-2, R-3, UR-3, PD, U-V		
Medium-High Density Residential (MHDR)	(0 to 35 du/ac) + workforce housing bonus	R-2, R-3, UR-3, PD, U-V		
High Density Residential (HDR)	(0 to 50 du/ac) + workforce housing bonus	R-2, R-3, UR-3, PD, U-V		

Future Land Use and Zoning Correlation				
FLUM Designation	Density/Intensity	Zoning Districts		
Urban and/or Non-Resident	ial			
Office (O)	1.25 FAR	P-O, PD		
	Unless otherwise restricted by County policy or code			
Commercial (C)	1.50 FAR unless otherwise restricted or increased by County policy or code	C-1, C-2, C-3, P-O, PD		
Industrial (IND)	.75 FAR	I-1A, I-1/I-5, I-2/I-3, I-4, PD		
Institutional (INST)	2.0 FAR	Any		
Educational (EDU)	2.0 FAR	PD		
Urban Mixed Use				
Planned Development (PD)	See FLU8.1.2 and FLU8.1.4	PD		
I-Drive Activity Center Mixed Use (ACMU) I-Drive Activity Center Residential (ACR)	See I-Drive Element	PD		
Mixed-Use Corridor (MUC) (Staff-initiated)	3.0 FAR unless otherwise restricted by County policy or code (11 to 20 DU/AC)	PD, (Mixed Use District – to be developed); Staff-initiated; Urban Service Area only		
Area Specific				
Neighborhood Center (NC) Neighborhood Activity Corridor (NAC) Neighborhood Residential (NR)	40 DU/AC (2.0) 25 DU/AC (1.0) 20 DU/AC (.40) Study required per FLU8.3.1	NC NAC NR		
Village Classification (V) (Horizon West)	See Policy FLU4.1.9	PD within adopted Village Boundary or conventiona zoning districts within a Rural Residential Enclave. (See below)		
Traditional Neighborhood Development (TND)		PD		
Growth Center (GC)	See FLU Goal 7	PD		
Innovation Way Overlay	See FLU Goal 5	Innovation Way – Planned Development – Regulating Plan (IW-PD-RP)		
I-Drive District Overlay	See Conceptual Regulating Plan, Map 23 of Future Land Use Map Series	PD, C-1, C-2, I-2/I-3		
Rural Residential Enclave (FLUM designation varies)	See Objective OBJ2.5, related subpolicies, and Maps 25(a) through 25(d)(f) of the Future Land Use Map Series.	PD, R-CE, A-1, A-2, A-R, R-1A, R-1AA (See: Maps 25(a) through 25(d)(f) of the Future Land Use Map Series for minimum area requirements and location of identified Rural Residential Corridors.		
***	***	***		

77

78

79

* * *

Section 5. Effective Dates for Ordinance and Amendment.

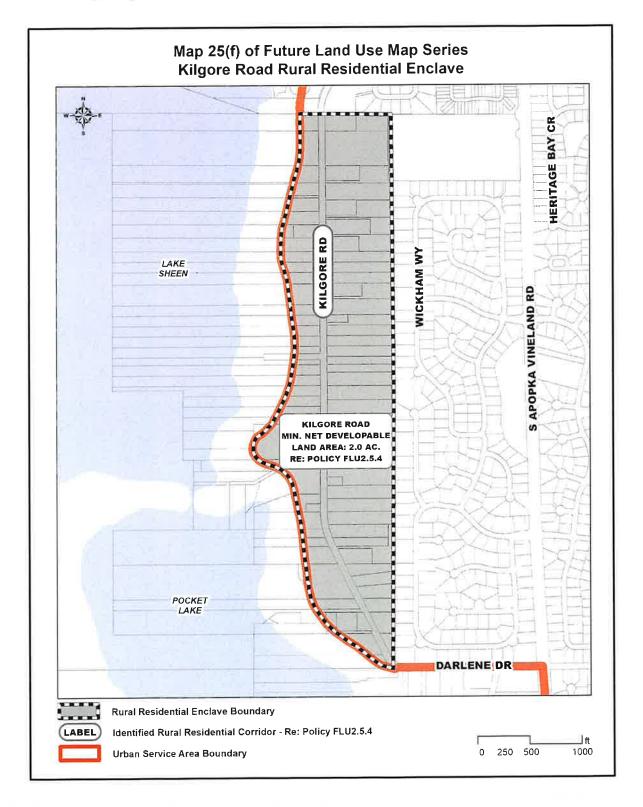
(a) This ordinance shall become effective as provided by general law.

4

80	(b) In accordance with Section 163.3184(3)(c)4., Florida Statutes, no plan amendment				
81	adopted under this ordinance becomes effective until 31 days after the Department of Commerce				
82	(DOC) notifies the County that the plan amendment package is complete. However, if an				
83	amendment is timely challenged, the amendment shall not become effective until the DOC or the				
84	Administration Commission issues a final order determining the challenged amendment to be in				
85	compliance.				
86	(c) No development orders, development permits, or land uses dependent on this				
87	amendment may be issued or commence before the amendment has become effective.				
88 89 90 91	ADOPTED THIS 22nd DAY OF APRIL, 2025.				
92					
93	ORANGE COUNTY, FLORIDA				
94	By: Board of County Commissioners				
95 96					
90 97					
98	By:				
99	Jerry L. Demings				
100	Orange County Mayor				
101					
102	ATTEST: Phil Diamond, CPA, County Comptroller				
103	As Clerk to the Board of County Commissioners				
104 105					
105					
107 108	By: Deputy Clerk				
109					

APPENDIX "A"

MAP 25(f) OF THE FUTURE LAND USE MAP SERIES KILGORE ROAD RURAL RESIDENTIAL ENCLAVE



From: Resta, James H
To: Watson, Sue

Subject: FW: Orange County proposed comprehensive plan amendment 25-01ESR

Date: Thursday, March 6, 2025 3:01:58 PM

Attachments: image001.png

FYI – please see below.

Jim Resta, AICP | Chief Planner

Orange County Planning Division Comprehensive Planning Section 201 S. Rosalind Ave. Orlando, FL 32801 407.836.5624

From: Steve Fitzgibbons <SFitzgibbons@sjrwmd.com>

Sent: Thursday, March 6, 2025 2:57 PM

To: Vargas, Alberto A <Alberto.Vargas@ocfl.net>; Resta, James H <James.Resta@ocfl.net>

Cc: DCPexter@commerce.fl.gov

Subject: Orange County proposed comprehensive plan amendment 25-01ESR

CAUTION: This email originated from outside of the organization. Do not click links or open attachments unless you recognize the sender and know the content is safe.

Dear Mr. Vargas,

St. Johns River Water Management District (SJRWMD) staff have reviewed Orange County proposed comprehensive plan amendment 25-01ESR in accordance with the provisions of Chapter 163, Florida Statutes (F.S.). Based upon review of the submitted materials, SJRWMD staff have no comments on the proposed amendment. Please note that Orange County is within the boundaries of both the SJRWMD and South Florida Water Management District. The South Florida Water Management District will provide their comments in a separate response.

If you have any questions or need additional information, please contact me.

Sincerely, Steve Fitzgibbons

Steven Fitzgibbons, AICP Intergovernmental Planner St. Johns River Water Management District 7775 Baymeadows Way, Suite 102 Jacksonville, FL 32256 Office (386) 312-2369

Email: sfitzgib@sjrwmd.com Website: www.sjrwmd.com

Connect with us: Newsletter, Facebook, Twitter, Instagram, YouTube, Pinterest



We value your opinion. Please take a few minutes to share your comments on the service you received from the District by clicking this <u>link</u>

Notices

- Emails to and from the St. Johns River Water Management District are archived and, unless exempt or confidential by law, are subject to being made available to the public upon request. Users should not have an expectation of confidentiality or privacy.
- Individuals lobbying the District must be registered as lobbyists (§112.3261, Florida Statutes). Details, applicability and the registration form are available at http://www.sirwmd.com/lobbyist/



RON DESANTIS GOVERNOR 719 S. Woodland Boulevard DeLand, Florida 32720 JARED W. PERDUE, P.E. SECRETARY

March 13, 2024

Mr. James Resta, AICP Chief Planner Orange County Planning Division 201 South Rosalind Avenue, 2nd Floor Post Office Box 1393 Orlando FL 32802-1393

Subject: Orange County Proposed Comprehensive Plan Amendment 25-01ESR

Dear Mr. Resta,

Pursuant to Section 163.3184(3), Florida Statutes (F.S.), in its role as a reviewing agency as identified in Section 163.3184(1)(c), F.S., the Florida Department of Transportation (FDOT) reviewed proposed map amendment Orange County 25-01ESR. The comprehensive plan amendment (CPA) includes three amendments:

2024-2-B-CP-1 pertains to text and map amendments to the Future Land Use Element and Future Land Use Map Series of the Comprehensive Plan, to amend existing policies to create the Kilgore Road Rural Residential Enclave and add Map 25(f) to the Future Land Use Map Series. The Kilgore Road neighborhood is located along Kilgore Road, Darlene Drive, and Charles E. Limpus Road, just west of S Apopka Vineland Road.

2024-2-B-CP-2 pertains to text and map amendments to the Future Land Use Element and Future Land Use Map Series of the Comprehensive Plan, to amend existing policies to reduce the size of the existing Lake Pickett Study Area.

2024-2-B-CP-3 pertains to text and map amendments to the Future Land Use Element and Future Land Use Map Series of the Comprehensive Plan, amending policies to include a new Orange County Charter Section 506 – Rural Boundary and Rural Area which establishes the Rural Boundary / Rural Area and new Map 5b to the Future Land Use Map Series.

Data and Analysis:

2024-2-B-CP-1

The Kilgore Road neighborhood falls within the Urban Service Area (USA) has an adopted Low Density Residential (LDR) Future Land Use (FLU) designation, with a maximum allowable density of 4.0 dwelling units per net acre. This amendment would designate the portion of the Kilgore Road neighborhood within the USA as a Rural Residential Enclave and establish a lower density

with a minimum 2.0-acre net developable land area requirement for the new Rural Residential Enclave.

2024-2-B-CP-2

This amendment proposes to change Map 22 of the Future Land Use Map (FLUM) Series, *Lake Pickett Study Area and Communities*, to remove all properties with a Rural/Agricultural FLU designation and to make corresponding changes to the Lake Pickett policies and other related policies, including the deletion of references to "two" Lake Pickett communities. A total of 43 parcel are proposed to remove. Changes in intensities and densities are not proposed with this amendment.

2024-2-B-CP-3

The proposed amendment establishes the Rural Boundary and Rural Area which initially consists of all lands lying in unincorporated County. Changes in intensities and densities are not proposed with this amendment.

We appreciate the opportunity to review the proposed amendment. Please transmit a copy of the amendment, along with the supporting data and analysis, to the District upon its adoption. The Department reserves the right to comment if the proposed amendment changes between transmittal and adoption.

Thank you for coordinating the review of this proposed amendment with FDOT. If you have any questions, you may contact me at 386-943-5457 or by email at james.rodriguez@dot.state.fl.us.

Tiffany Hill, FDOT

Sincerely,

James Rodriguez

Systems Planning Coordinator

James Jadreguez

cc: Donna Harris, FL Commerce

Melissa McKinney, FDOT